

Kilkenny Northern Ring Road Extension –

(Freshford Road to Castlecomer Road)

Environmental Impact Statement

Environmental Impact Statement Volume 3: Figures





Client: Kilkenny County Council

Date: 15th November 2013

Job Number: 07_088

Civil Engineering Structural Engineerin Transport Engineering Environmental Project Engineering Manage Health and Safety



Clifton Scannell Emerson Associates Limited,

Consulting Engineers, Seafort Lodge, Castlesdawson Avenue, Blackrock, Co. Dublin, Ireland. T. +353 1 2885006 F. +353 1 2833466 E. info@csea.ie W. www.csea.ie

Document Control Sheet

Project Name: Kilkenny Northern Ring Road Extension – (Freshford Road to Castlecomer

Road)

Project Number: 07_088

Report Title: Environmental Impact Statement - Volume 3: Figures

Filename: Environmental Impact Statement - Volume 3

File Path: 07_088\Environmental Impact Assessment\\Environmental Impact Statement - Volume 3.DOC

Issue No.	Issue Status	Date	Prepared by	Checked by
1 st	DRAFT	31/05/13	CAB	GE
2 nd	DRAFT	15/11/13	CAB	GE

Project Number: 07_088

Project: Kilkenny Northern Ring Road Extension – (Freshford Road to Castlecomer Road)

Title: Environmental Impact Statement - Volume 3: Figures



PREFACE

THIS ENVIRONMENTAL IMPACT STATEMENT CONSISTS OF THE FOLLOWING FOUR DOCUMENTS:

VOLUME 1
NON-TECHNICAL SUMMARY

VOLUME 2 MAIN REPORT

VOLUME 3 FIGURES

VOLUME 4
APPENDICES



TABLE OF CONTENTS

VOLUME 3 FIGURES

Figure 1.01	Overall Location Map
Figure 1.02	Overall Layout
Figure 2.01	Projected Traffic Flows
Figure 2.02	Scheme Identified on Kilkenny City & Environs Development Plan 2008-2014 Zoning Objectives Map
Figure 3.01	Route Options
Figure 3.02	Profile Options
Figure 4.01	Proposed Road Layout: Plan, Long Section and Cross Section Sheet 1 of 2
Figure 4.02	Proposed Road Layout: Plan, Long Section and Cross Section Sheet 2 of 2
Figure 4.03	Proposed Bridge: Long Section and Cross Section
Figure 5.01	Modelled Existing Road Network
Figure 5.02	Modelled 2019 Road Network
Figure 5.03	Modelled 2034 Road Network
Figure 5.04	Kilkenny City & Environs Development Plan 2008-2014 (Variation 1) Zoning Objectives Map
Figure 5.05	Traffic Model Zones – Central Area Zone Plan
Figure 5.06	Traffic Model Zones – External Area Zone Plan
Figure 5.07	Traffic Model Zones – National/ Regional Zone Plan
Figure 5.08	Future Traffic Flows
Figure 8.01	Location of Electronic Gauges for Recording Flood Levels and Modelled River Reach
Figure 9.01	Bedrock Geology
Figure 9.02	Subsoils
Figure 9.03	Soils
Figure 9.04a	Gravel Aquifer
Figure 9.04b	Bedrock Aquifer

Project Number: 07_088

Project: Kilkenny Northern Ring Road Extension – (Freshford Road to Castlecomer Road)

Title: Environmental Impact Statement - Volume 3: Figures



Figure 9.05	Aquifer Vulnerability
Figure 9.06	Groundwater Supply Wells
Figure 9.07	EPA Licensed Facilities
Figure 11.1	Noise Survey Locations
Figure 11.2	Assessment Receiver Locations
Figure 11.3	Noise Barrier Locations
Figure 13.1	RMP Map for County Kilkenny, sheets 14 & 19, showing site location
Figure 13.2	Extract of Down Survey Map 1656
Figure 13.3	Extract of First edition Ordnance Survey Map, sheets 14 & 19, 1839
Figure 13.4	Extract of Second edition Ordnance Survey Map, sheets 14 & 19, 1900
Figure 13.5	Aerial photography showing proposed route
Figure 13.6	Proposed route options for the Northern Ring Road Extension
Figure 14.1	Proposed Land Take

PLATES

Plate 13.1	View east along the line of the proposed route through field 1 & 2 from the Freshford Road, with the former demesne boundary visible in foreground
Plate 13.2	View of the folly from field 2, looking north
Plate 13.3	View of River Nore from field 2, looking east
Plate 13.4	View of Auteven Hospital from the proposed route in field 2, looking south
Plate 13.5	View of River Nore from the east bank in field 3
Plate 13.6	View along Bleach Road, looking south/southwest
Plate 13.7	View east along the proposed route through fields 3 & 4
Plate 13.8	View southeast along possible remains of mill-race in field 5
Plate 13.9	View of recorded enclosure site KK014-065 from proposed route in field 5, looking north/northeast
Plate 13.10	View west along the proposed route through fields 5 $\&$ 6, with recorded enclosure site KK014-065 on ridge at right side of photo
Plate 13.11	View of recorded enclosure site KK014-065 from proposed route in field 6, looking north/northwest
Plate 13.12	Farm complex AH 4 viewed from the proposed route
Plate 13.13	Laneway along the top of the railway embankment, looking north/northwest
Plate 13.14	View of surviving underpass of former GSWR railway at Dunmore House
Plate 13.15	Field 7, looking north from proposed route
Plate 13.16	Derelict cottage and outbuilding AH 1, looking west
Plate 13.17	Farm complex AH 4 – view of house from south
Plate 13.18	Farm complex AH 4 – view of farm buildings from southeast



FIGURE 1.01

Overall Location Map

&

FIGURE 1.02

Overall Layout

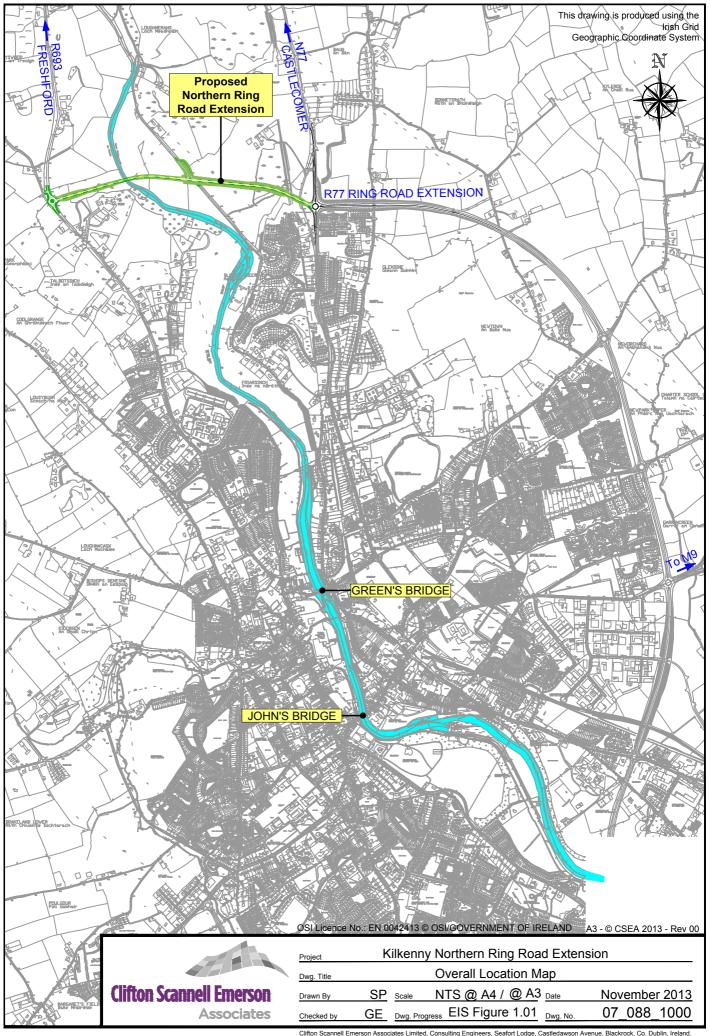






FIGURE 2.01

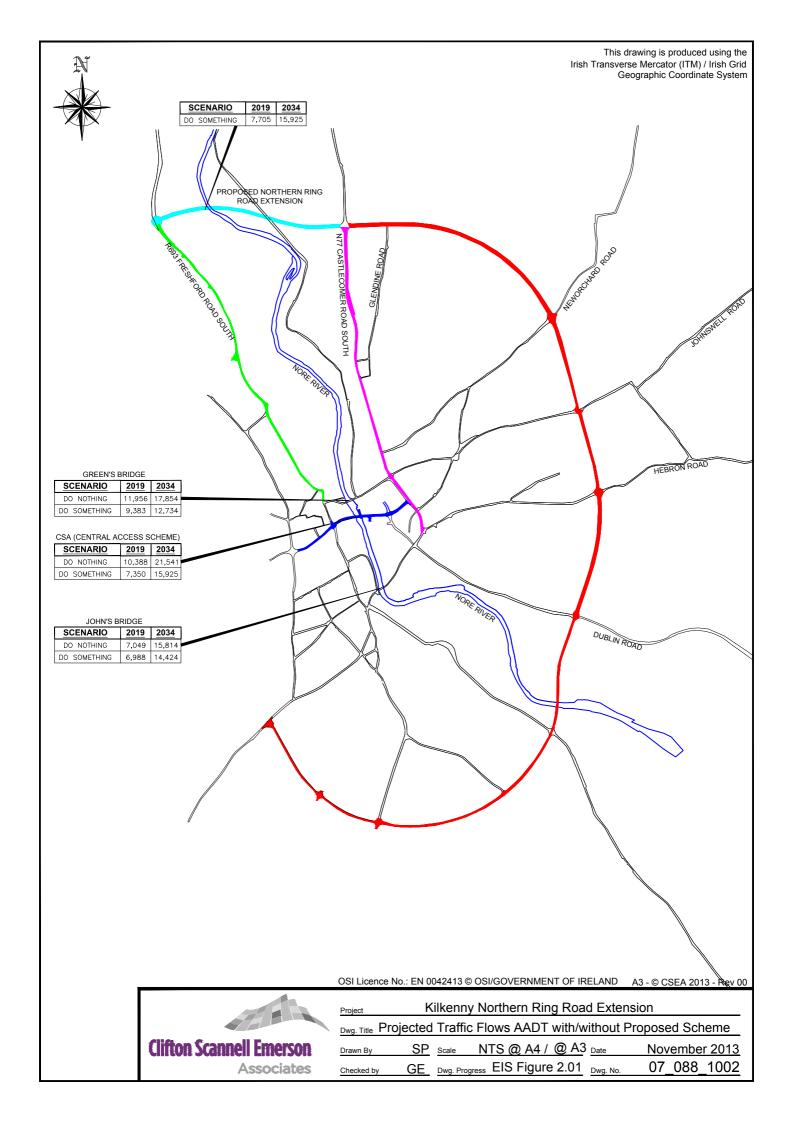
Projected Traffic Flows

&

FIGURE 2.02

Scheme Identified on Kilkenny City & Environs

Development Plan



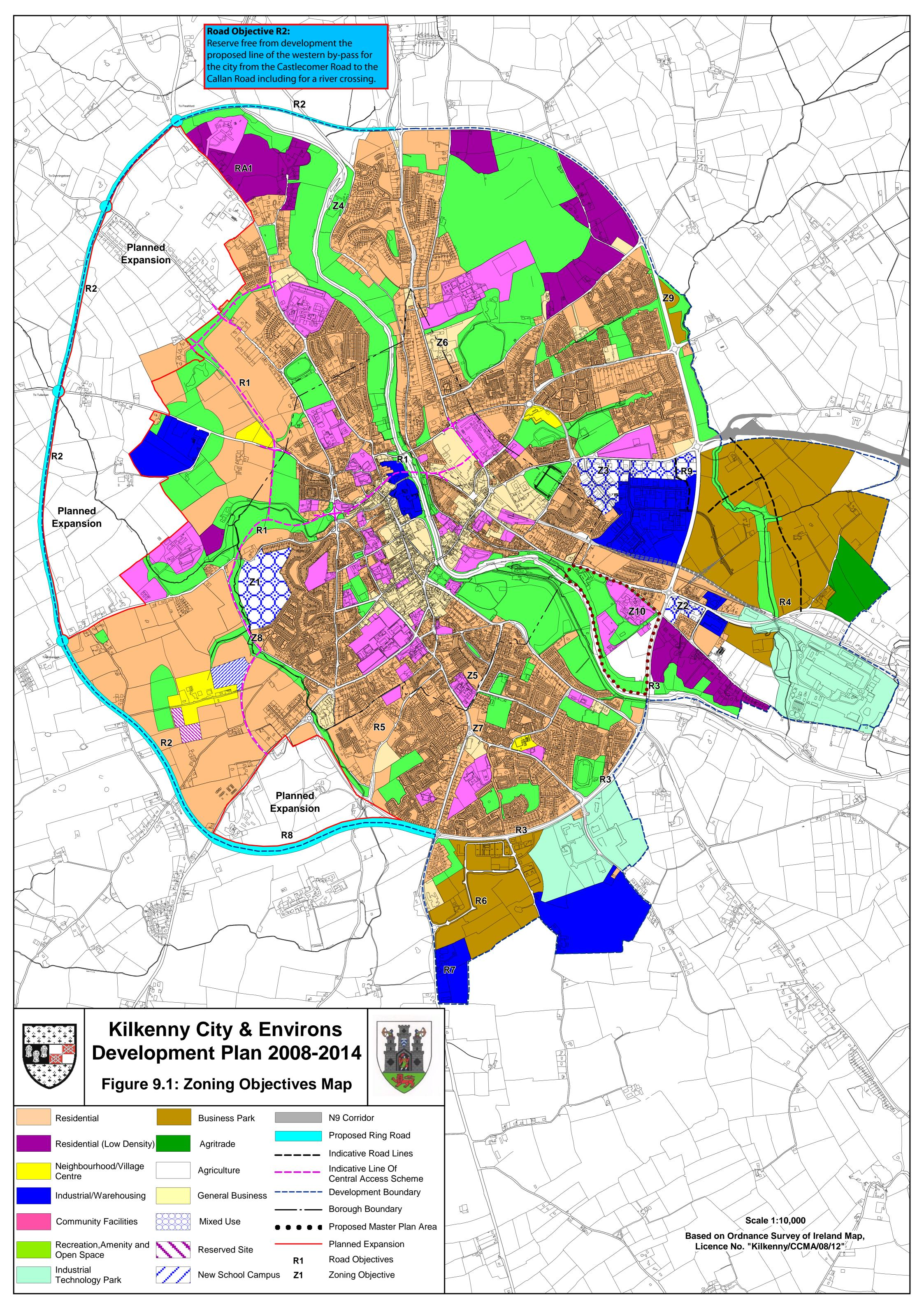




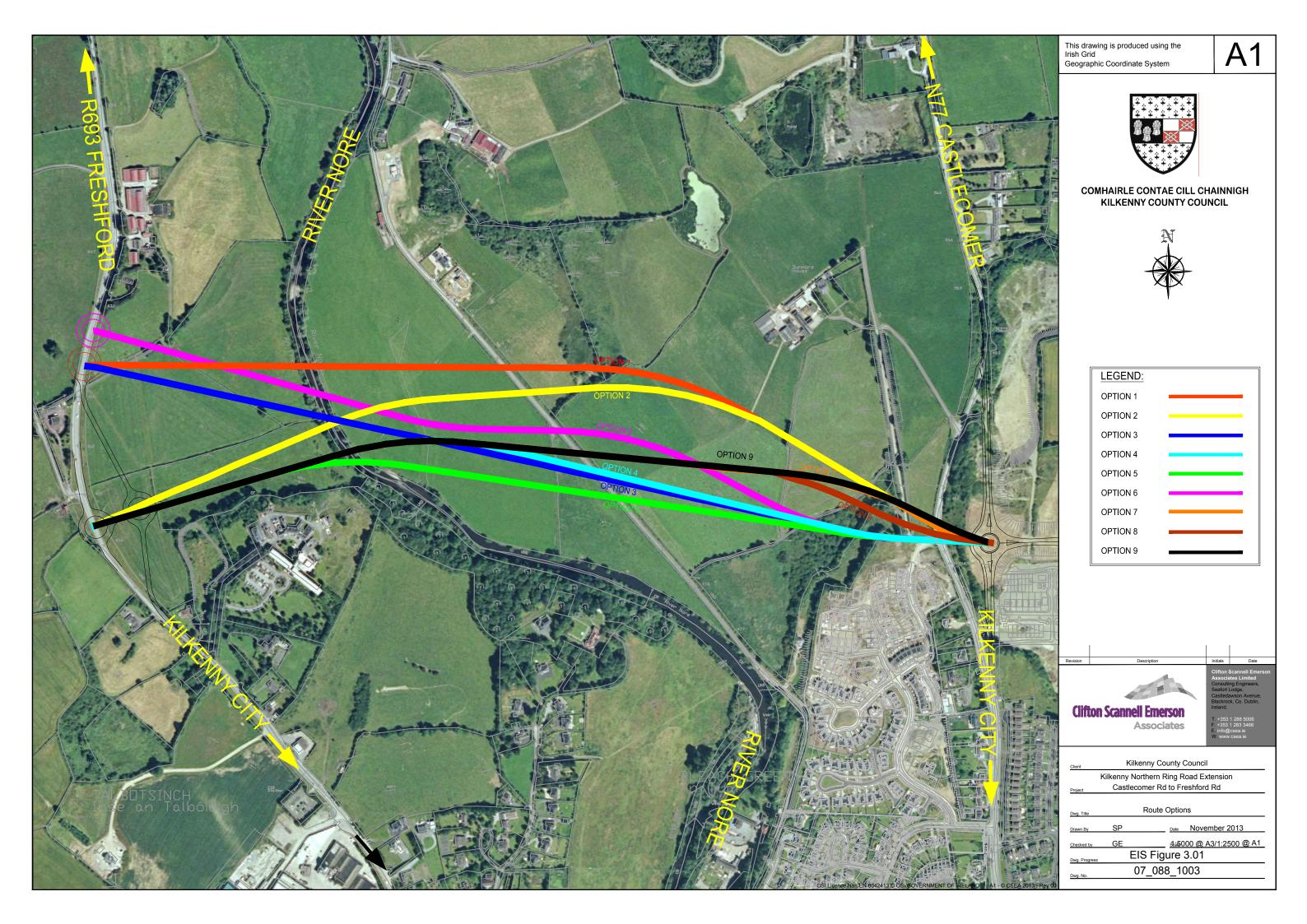
FIGURE 3.01

Route Options

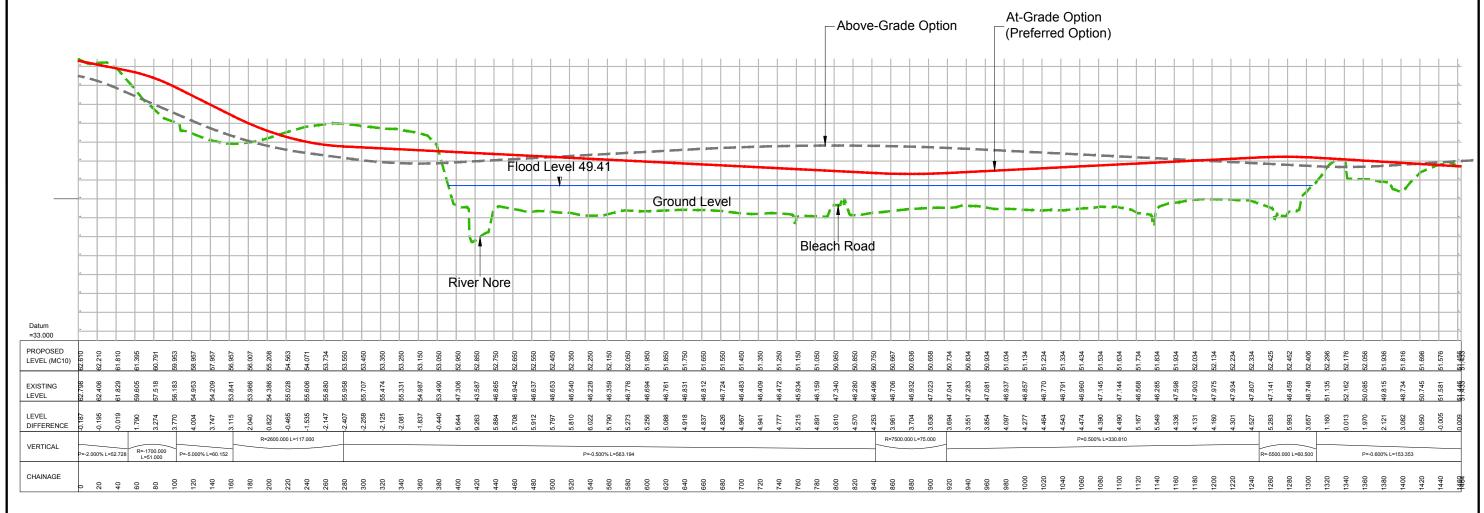
&

FIGURE 3.02

Profile Options



This drawing is produced using the Irish Grid Geographic Coordinate System



Profile Options

Horizontal Scale 1:2500 Vertical Scale 1:250





Project	Kilkenny Northern Ring Road Extension					
Dwg. Title	owg. Title Profile Options					
Drawn By	SP Scale	As Shown @ A3 Date	November 2013			
Checked by	GE Dwg. Progress	s EIS Figure 3.02 _{Dwg. No.}	07_088_1004			



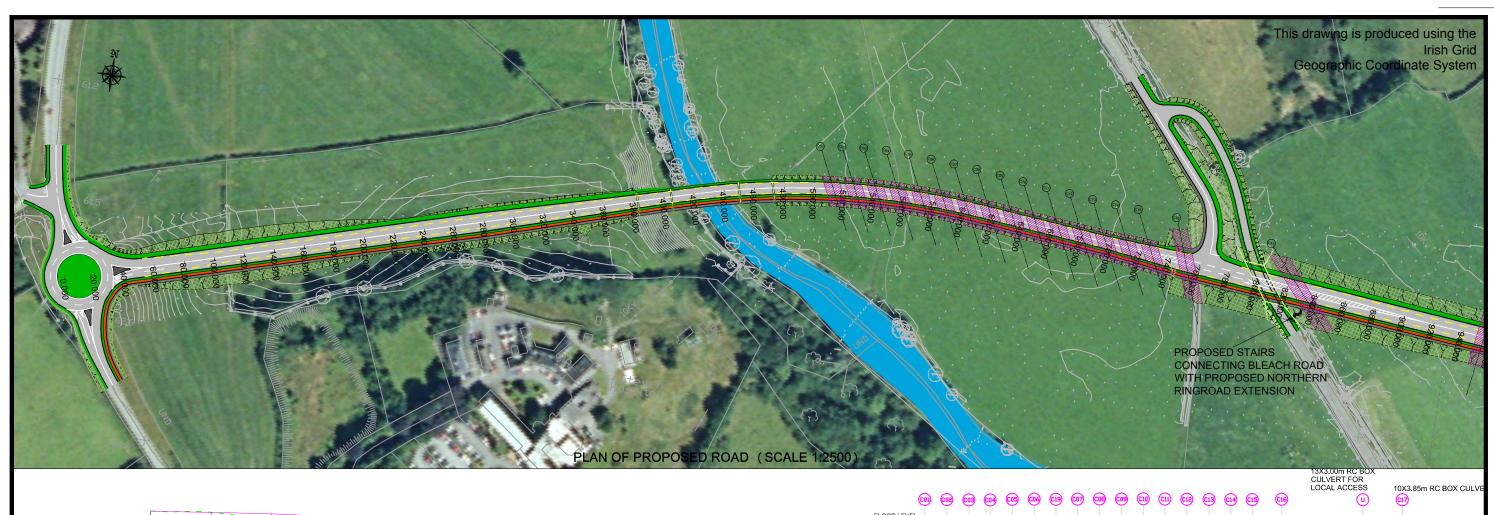
FIGURE 4.01 & 4.02

Proposed Road Layout: Plan, Long Section and Cross Section,

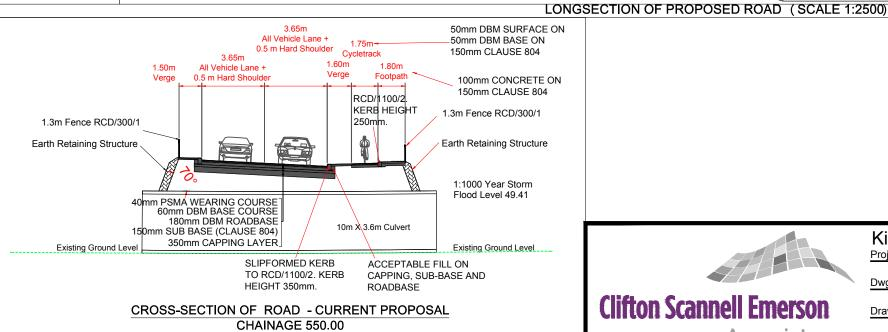
&

FIGURE 4.03

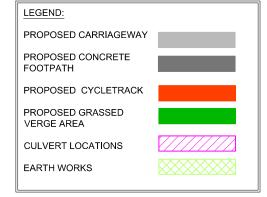
Proposed Bridge: Long Section and Cross Section



														(ii) (iii) (iii) (iii)) (04 (05 (0	6 (19 (19 (19	COB COB CO	C11 C12 C13	C14 C15 (<u>(C16)</u>	U (<u>a</u>
Level Datum =33.000				·							`~ - ~ <u>·</u>		FLOOD LEVI (49,41)	46.524 IL 46.7	28 IL 46.607 IL 46.242 IL 46	IL 46.692 IL . 5.747 IL 46.728	46.815 IL 46.833	3 IL 46.690 IL 46.778 IL 46.4	IL 46.430 IL 46.444	46.411		46.380
ROPOSED LEVEL (MC10	62,610	61.810	60.791	58.957	56,994	55,515	54.652	54,349	54.149	53.949	53,749	53,549	53,349	53,149	52,949	52,749	52,549	52,349	52,149	51.949	51,749	51.549
XISTING LEVEL	62.798	61.829	57.518	54.953	53.841	54.386	55,606	55.958	55.474	54.987	47.306	46.865	46.637	46,540	46.359	46.694	46.831	46.724	46.409	45,934	47.340	46,496
EVEL DIFFERENCE	-0.187	-0.019	3.274	4.004	3.153	1.130	-0.954	-1.608	-1.325	-1.037	6.444	6.684	6.712	6.610	6.590	6.056	5.718	5.626	5.741	6.015	4.410	5.053
EFT CHANNEL		61.404	60.638	58.803	56.840	55.362	54.498	54.196	54.012	53.829	53.677	53.757	53.557	53.357	53.157	52.875	52.446	52.246	52.062	51.883	51.683	51.483
RIGHT CHANNEL		61.579	60.638	58.803	56.840	55.362	54,498	54.196	54.012	53.829	53.646	53.342	53.142	52.942	52.742	52.646	52.446	52.246	52.024	51,796	51,596	51.396
CHAINAGE	0	40	80	120	160	200	240	280	320	360	400	440	480	520	560	600	640	680	720	760	800	840
/ERTICAL	P=-2.000% L=52.7	728 R=	-1700,000 L=51,000 P	=-5.000% L=42.385	F	=2600,000 L=117,000									P=-	0.500% L=660.921						
HORIZONTAL		!				D=395.607					CL=43.00	10		R=510.000 L=150.032	•	CL=43.000						
SUPERELEVATION						e=2.500	e=2.500							e=5.000			e=	=2.500			e=1.077	e=2
SOI EREELVATION														e=5.000			_					



OSI Licence No.: EN 0042413 © OSI/GOVERNMENT OF IRELAND A3 - © CSEA 2013 - Rev 00



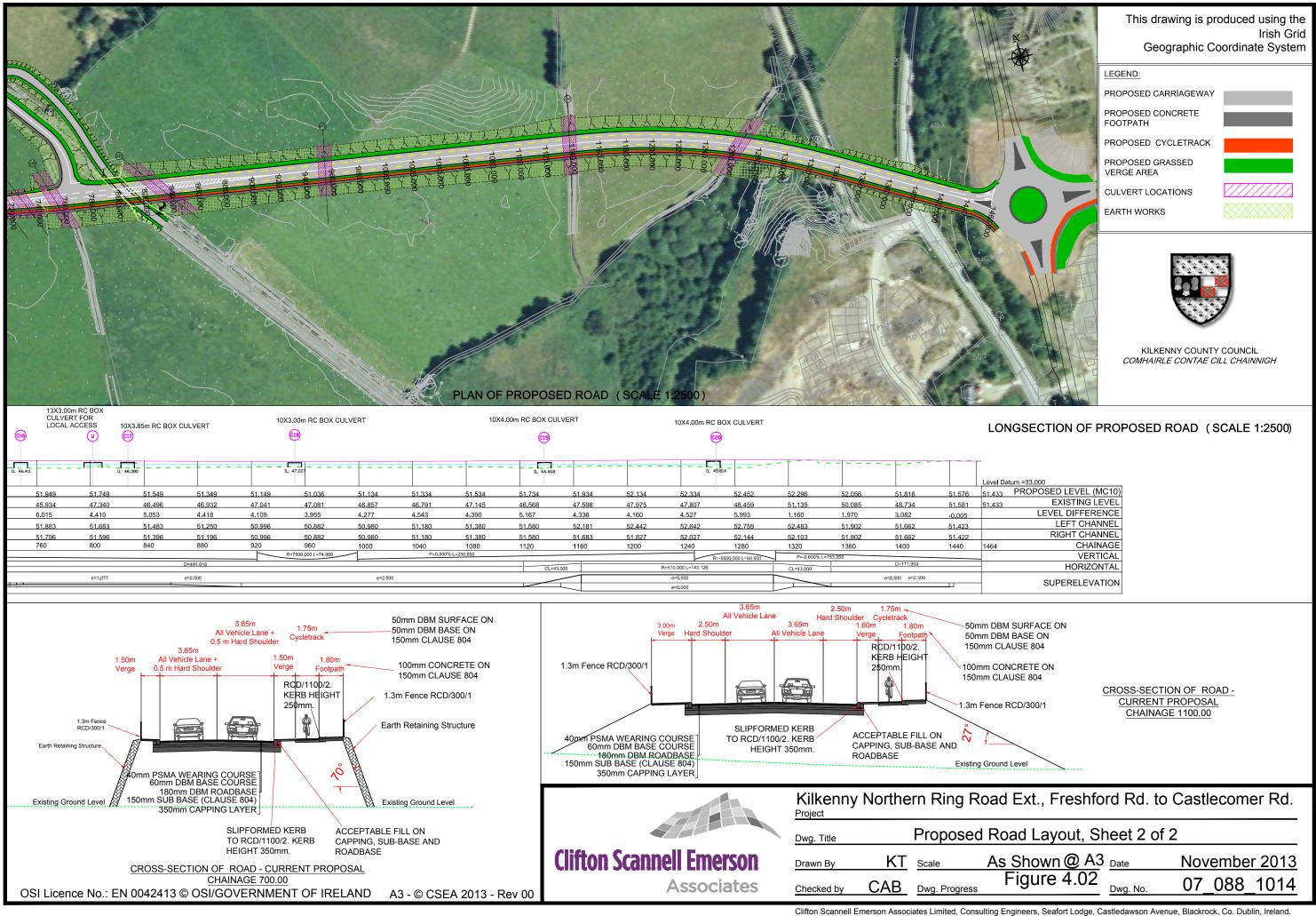


KILKENNY COUNTY COUNCIL COMHAIRLE CONTAE CILL CHAINNIGH



Kilkenny Northern Ring Road Ext., Freshford Rd. to Castlecomer Rd.

Proposed Road Layout, Sheet 1 of 2 Dwg. Title As Shown @ A3 Date KT Scale November 2013 Drawn By Figure 4.01 07 088 1013 CAB Dwg. Progress Checked by








FIGURE 5.01, 5.02 & 5.03

Modelled Road Network,

FIGURE 5.04

Kilkenny and Environs Development Plan,

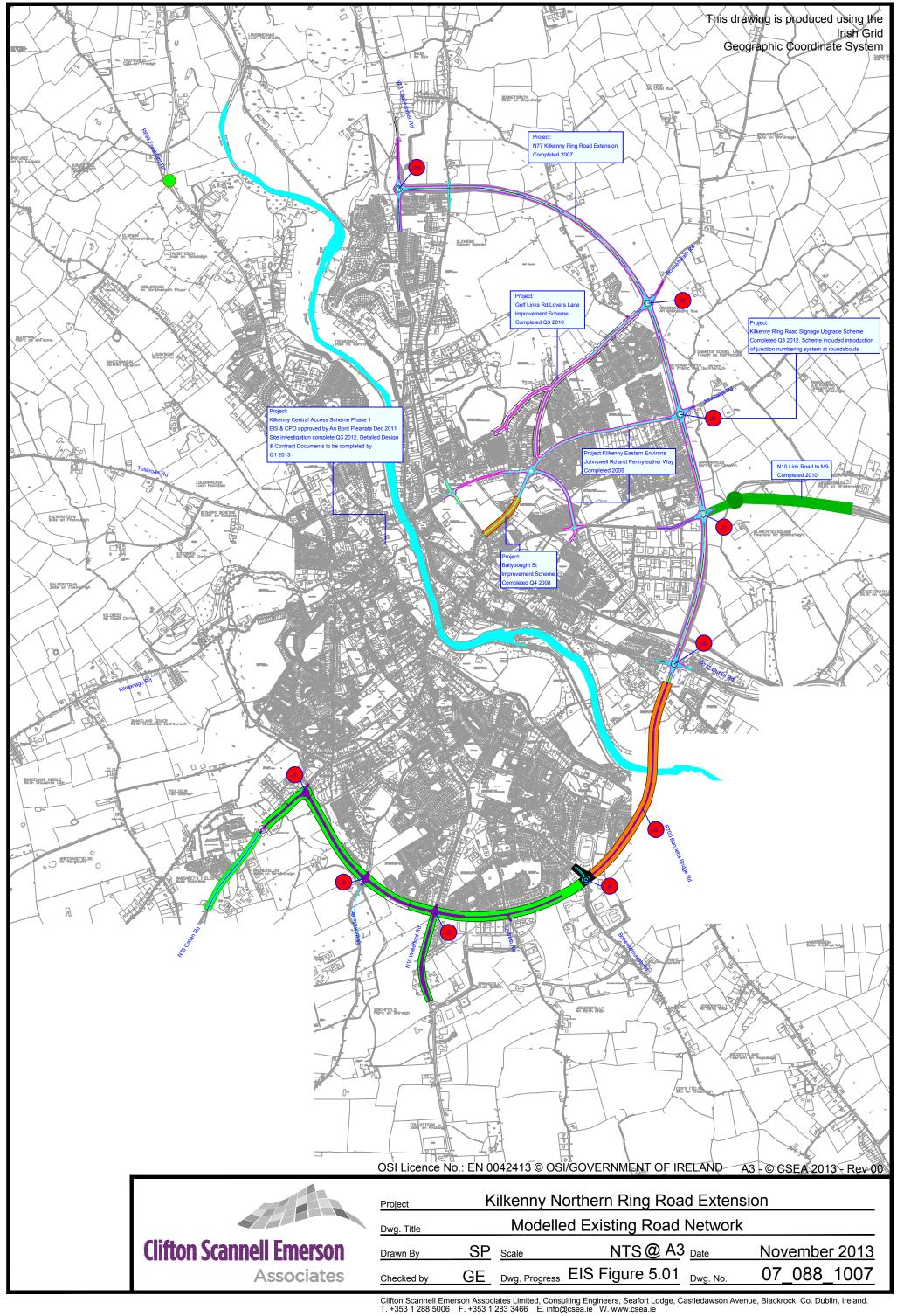
FIGURE 5.05, 5.06 & 5.07

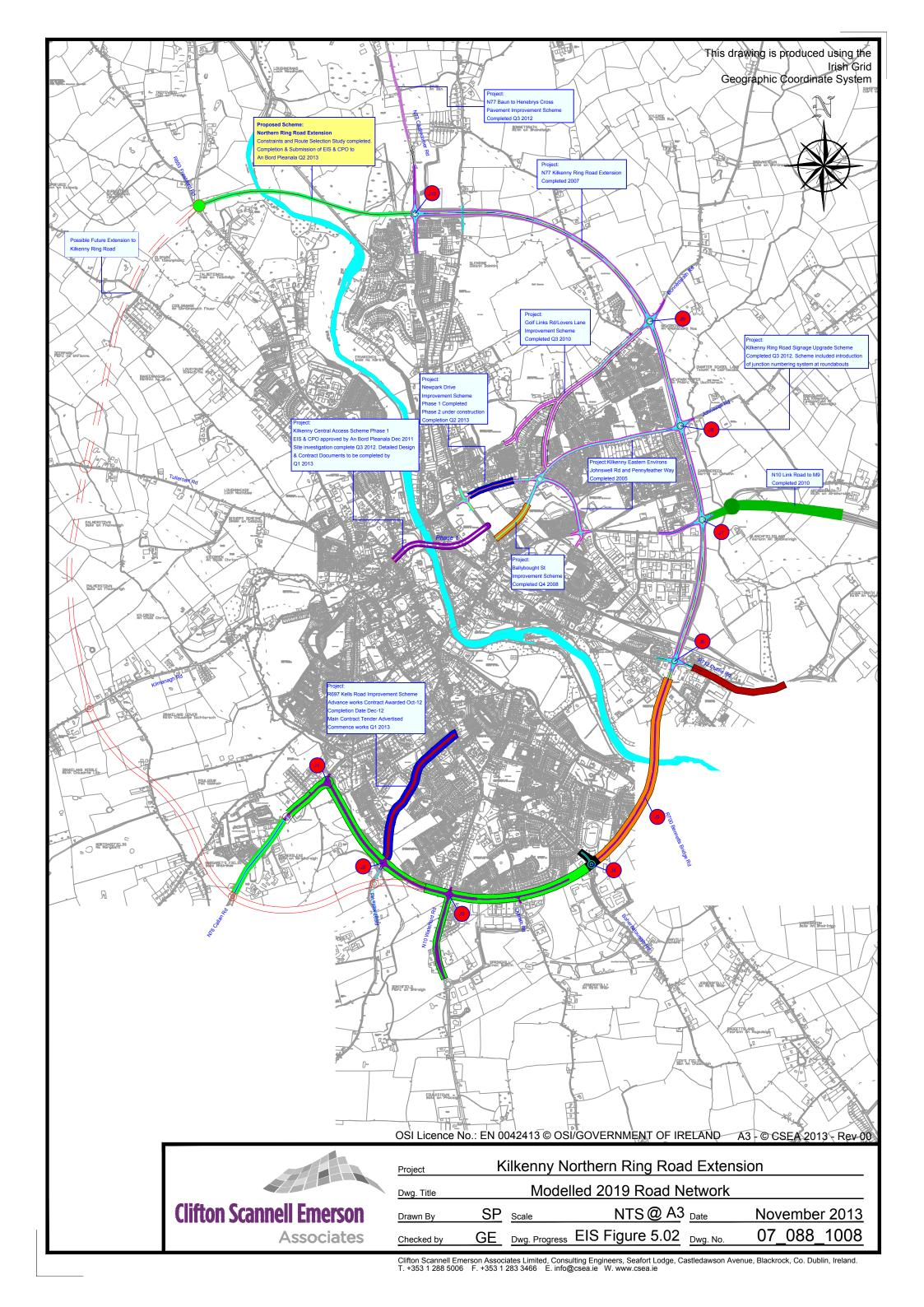
Traffic Model Zones

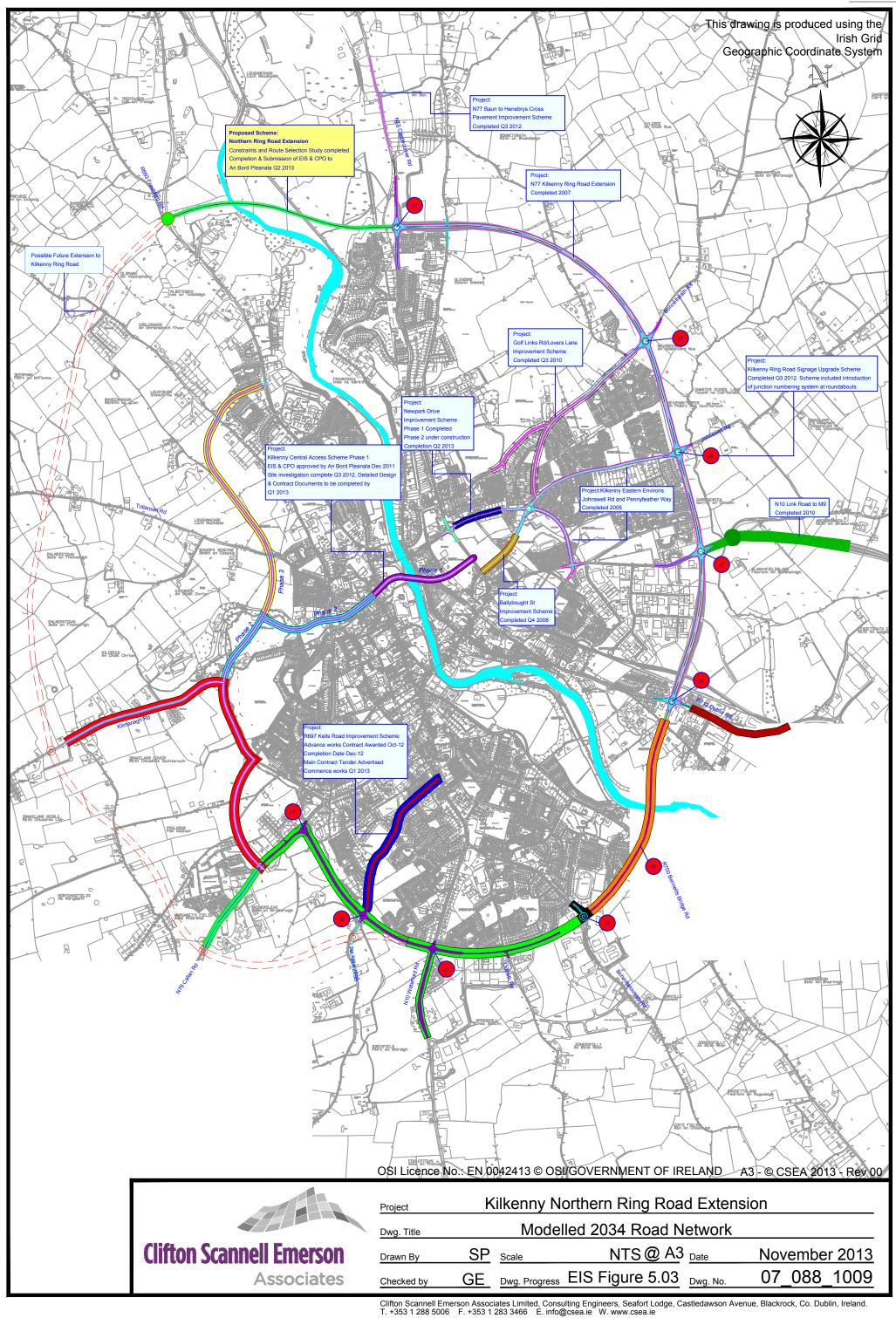
&

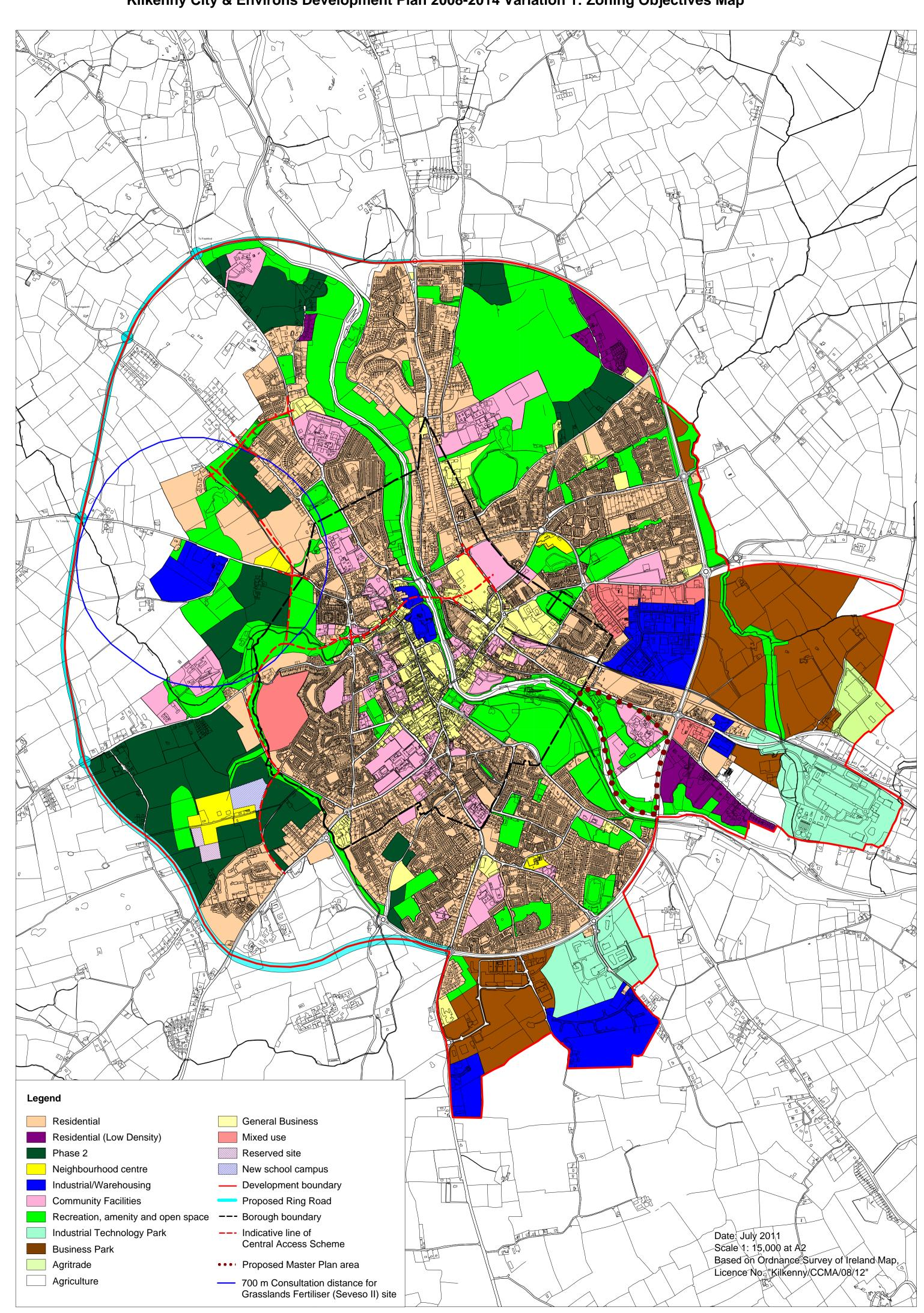
FIGURE 5.08

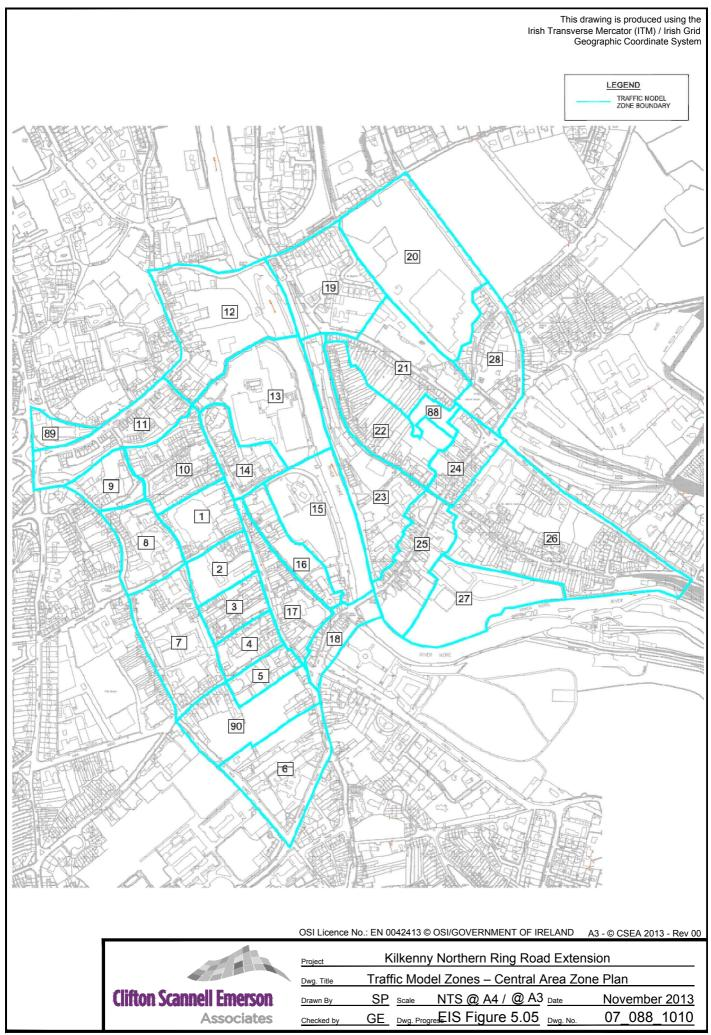
Future Traffic Flows

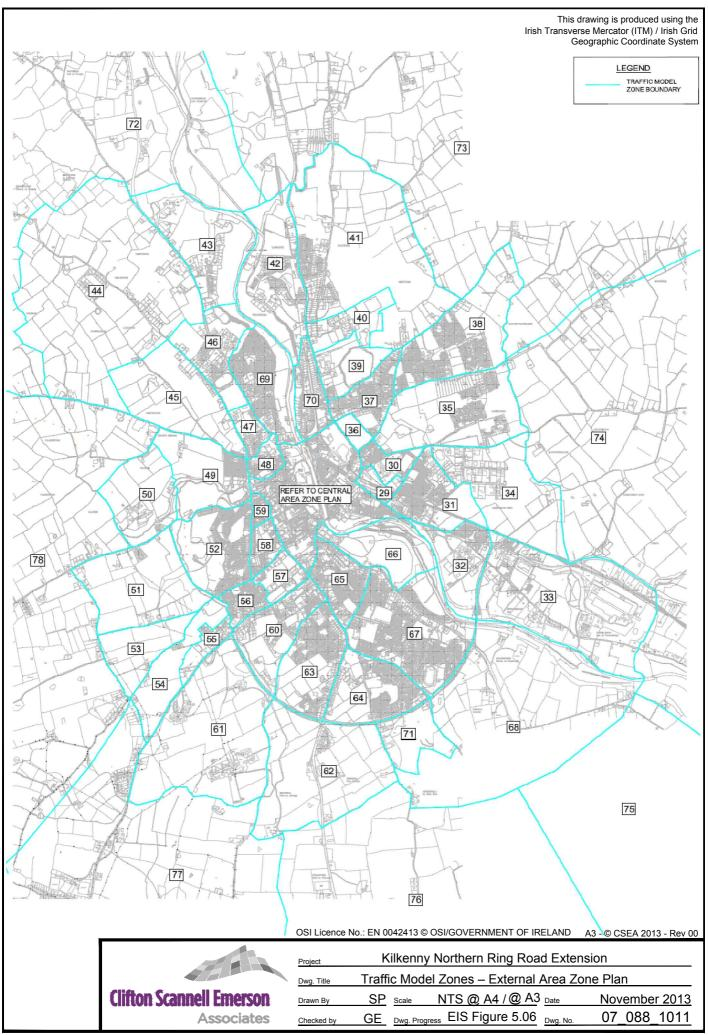


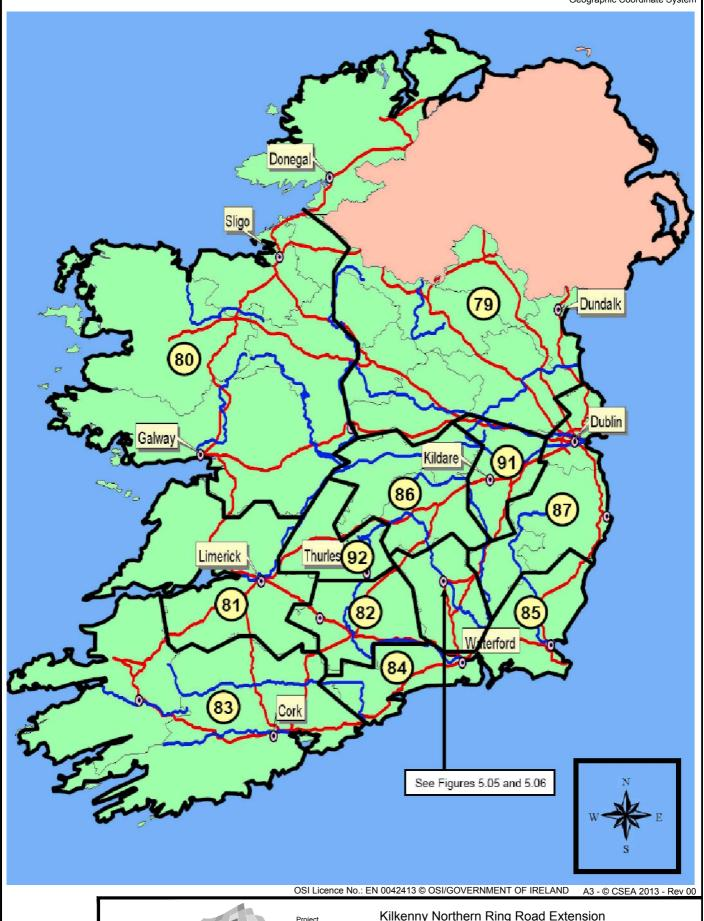












47.8
Clifton Scannell Emerson Associates

1	Project	Noise Kilkenny Northern Ring Road Extension					
1	Dwg. Title Traffic Model Zones - National/ Regional Zone Plan						
1	Drawn By	SP	Scale	NTS @ A4 / @ A3	Date	November 2013	
(Checked by	GE	Dwg. Pro	ogress EIS Figure 5.07	Dwg. No.	07_088_1012	

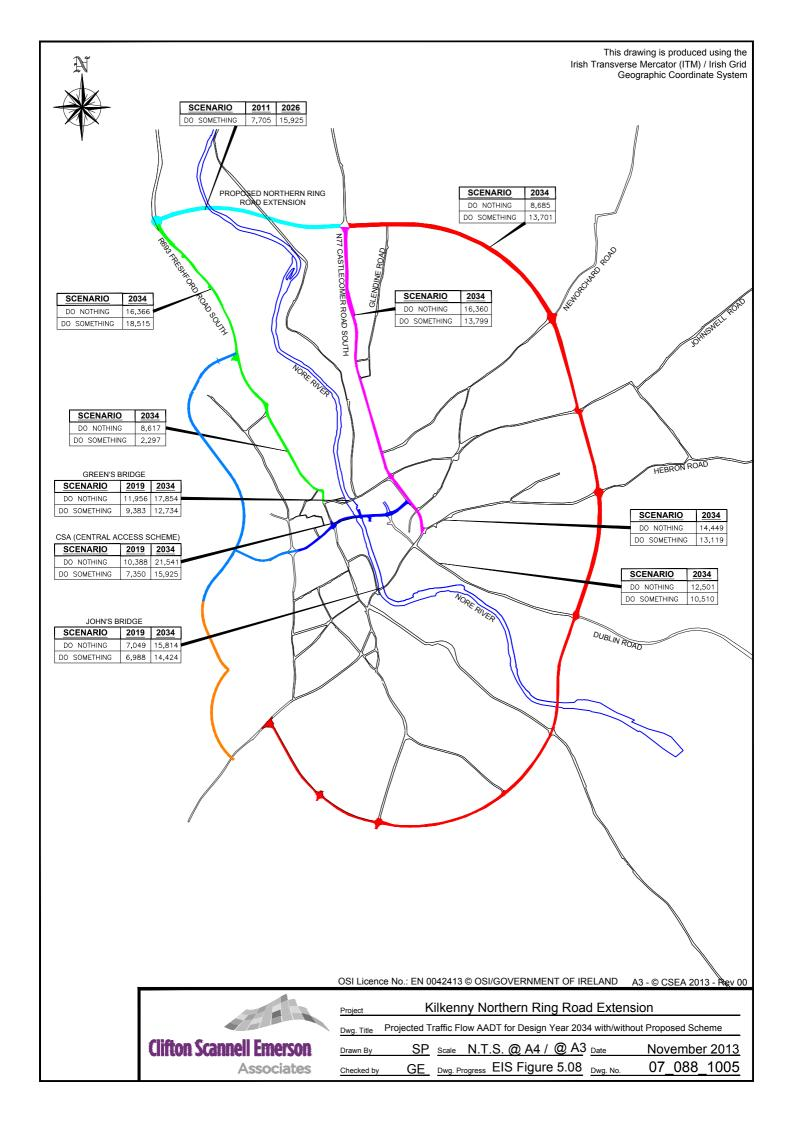




FIGURE 8.01

Location of Electronic Gauges for Recording Flood Levels and Modelled River Reach

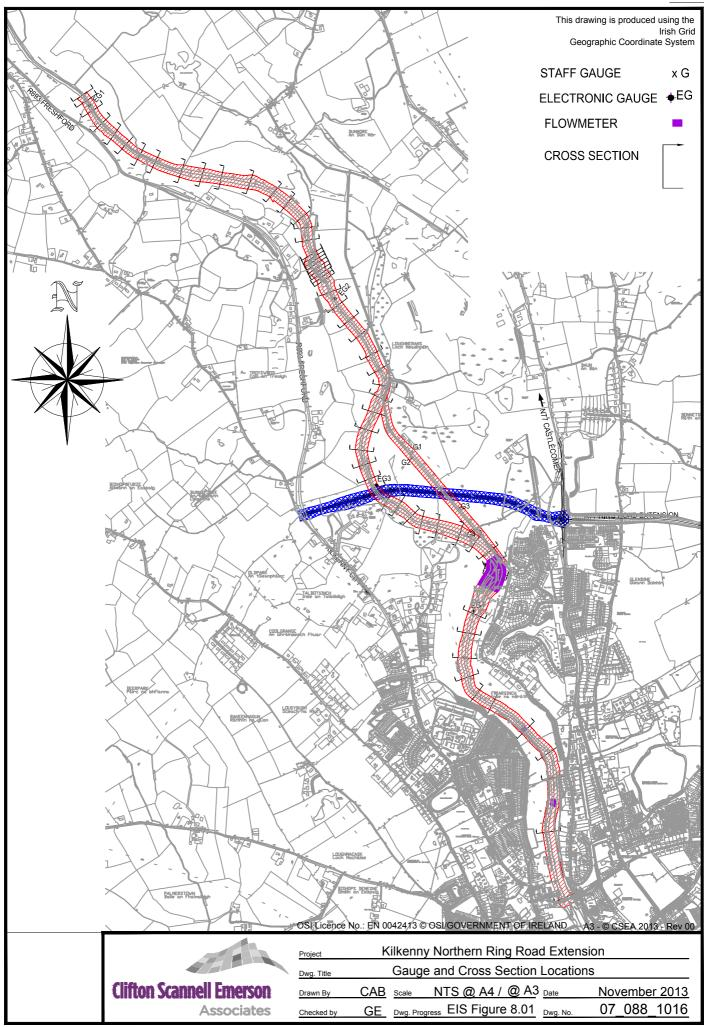




FIGURE 9.01, 9.02 & 9.03

Bedrock Geology, Subsoils and Soils,

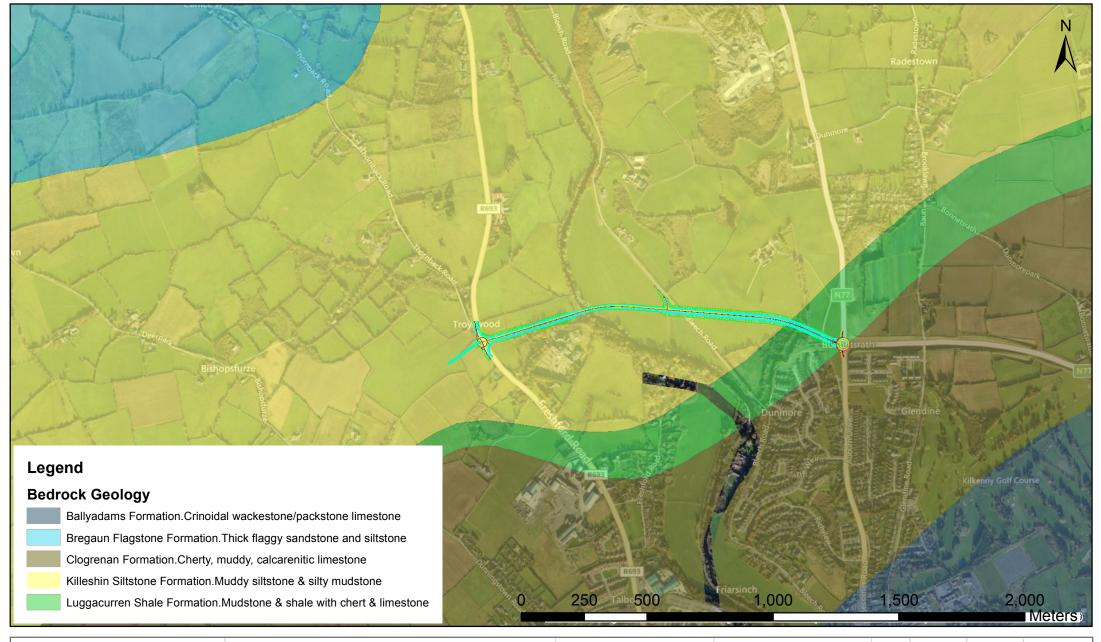
FIGURE 9.04a, 9.04b & 9.05

Gravel Aquifer, Bedrock Aquifer and Aquifer Vulnerability

&

FIGURE 9.07

EPA Licensed Facilities





AWN Consulting Ltd

The Tecpro Building, Clonshaugh Business & Technology Park Dublin 17,

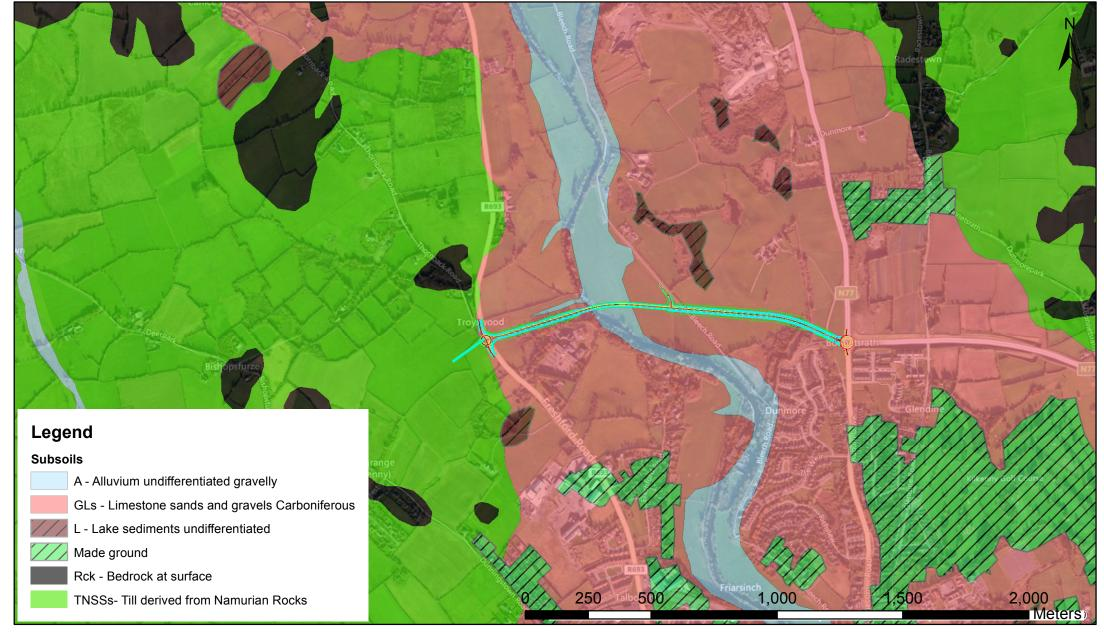
Tel: + 353 1 847 4220 Fax: + 353 1 847 4257 Clifton Scannell Emerson Associates

PROJECT:

CLIENT:

N77 Kilkenny Ring Rd Extension

	DRAWING TITLE:	DRAWN	CHECKED	APPROVI	ED A	PPD DATE
		D.C D.B D		D.B	01	/02/2013
Bedrock Geology				No. of Shts	SIZE	SCALE
		Figure	9.01	1	A4	1:15,000
	REVISION DESCRIPTION	DRAWII	NG NUMBER		SHEE	T REV





AWN Consulting Ltd

The Tecpro Building, Clonshaugh Business & Technology Park Dublin 17,

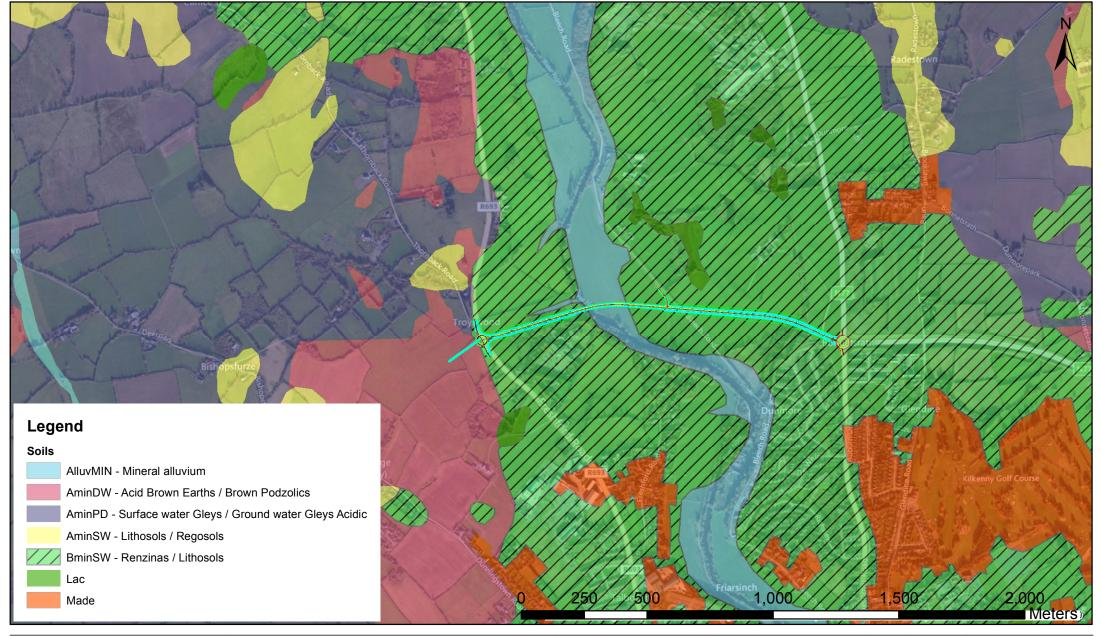
Tel: + 353 1 847 4220 Fax: + 353 1 847 4257 Clifton Scannell Emerson Associates

PROJECT:

CLIENT:

N77 Kilkenny Ring Rd Extension

DRAWING TITLE:	DRAWN	CHECKED	APPROV	ED AI	APPD DATE		
	D.C D.B		D.B	01	/02/2013		
Subsoils			No. of Shts	SIZE	SCALE		
	Figure	e 9.02	1	A4	1:15,000		
REVISION DESCRIPTION	DRAWI	NG NUMBER		SHEE	T REV		





AWN Consulting Ltd

The Tecpro Building, Clonshaugh Business & Technology Park Dublin 17,

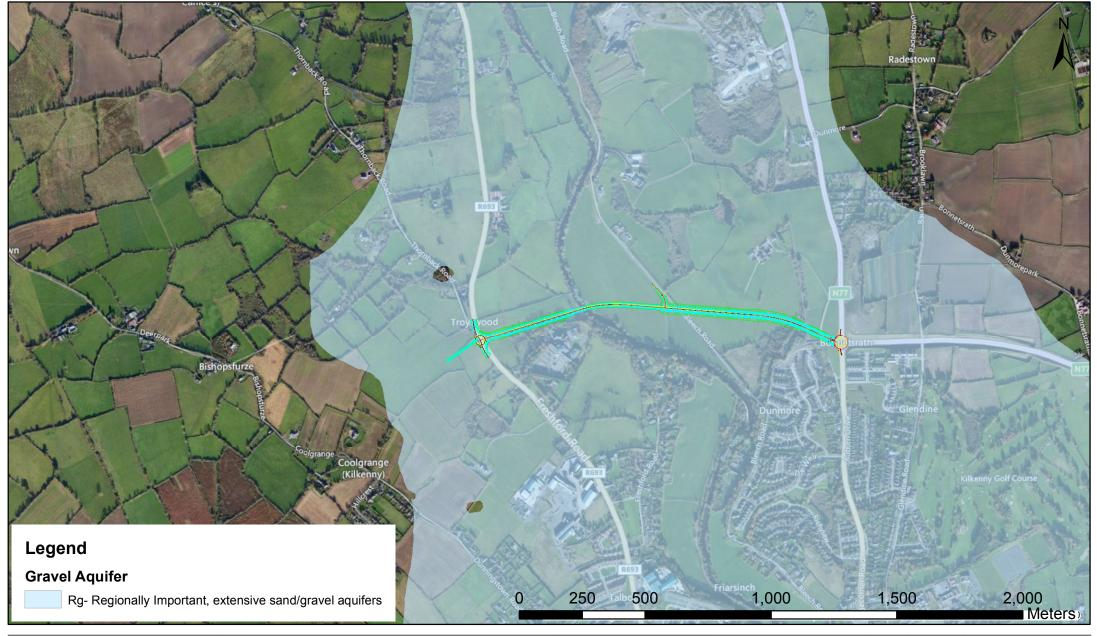
Tel: + 353 1 847 4220 Fax: + 353 1 847 4257 Clifton Scannell Emerson Associates

PROJECT:

CLIENT:

N77 Kilkenny Ring Rd Extension

	DRAWING TITLE:	DRAWN	APPROVI	ED	APPD DATE		
		D.C	D.B	D.B		01/0	02/2013
Soils				No. of Shts	SIZI	ZE SCALE	
		Figure	e 9.03	1	A4		1:15,000
	REVISION DESCRIPTION	DRAWII	NG NUMBER		SH	IEET	REV



awnconsulting | The | Clor | Dub | Tel:

AWN Consulting Ltd

The Tecpro Building, Clonshaugh Business & Technology Park Dublin 17,

Tel: + 353 1 847 4220 Fax: + 353 1 847 4257

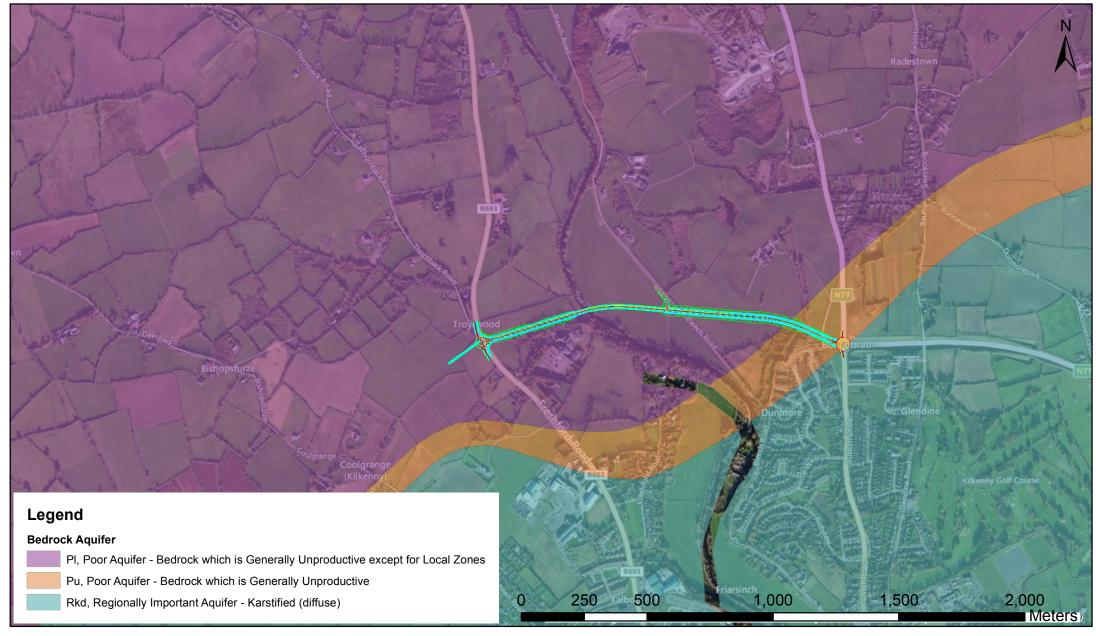
Clifton So	cannell
Emerson	Associates

PROJECT:

CLIENT:

N77 Kilkenny Ring Rd Extension

DRAWING TITLE:	DRAWN	CHECKED	APPROVE	D AF	APPD DATE	
	D.C	D.B	D.B	01	01/02/2013	
Gravel Aquifer			No. of Shts	SIZE	SCALE	
	Figure 9.04a		1	A4	1:15,000	
REVISION DESCRIPTION	DRAWII	NG NUMBER		SHEET	REV	



AWN Consulting Ltd awnconsulting

The Tecpro Building, Clonshaugh Business & Technology Park Dublin 17,

Tel: + 353 1 847 4220 Fax: + 353 1 847 4257

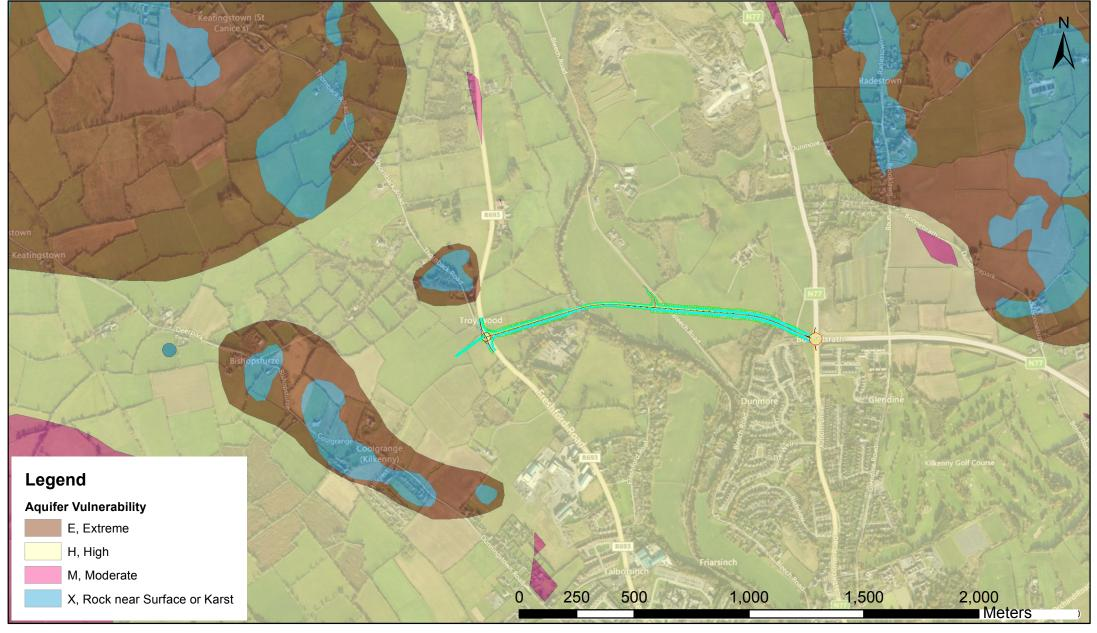
Clifton Scannell
Emerson Associates

PROJECT:

CLIENT:

N77 Kilkenny Ring Rd Extension

DRAWING TITLE:	DRAWN	CHECKED	APPROVED		APPD DATE	
	D.C	D.B	D.B		01/02/2013	
Bedrock Aquifer			No. of Shts	SIZE		SCALE
	Figure 9.04b		1	A4		1:15,000
REVISION DESCRIPTION	DRAWII	NG NUMBER		SHE	ΕT	REV



Copyright AWN CONSULTING LIMITED All rights reserved. No part of this work may be modified or reproduced or copied in any form or by means - graphic, electronic or mechanical, including photocopying, recording, taping or information retrieval system or used for any purpose other than its designated purpose, without the written permission of AWN Consulting Limited

AWN Consulting Ltd
The Tecpro Building.

The Tecpro Building, Clonshaugh Business & Technology Park Dublin 17,

Tel: + 353 1 847 4220 Fax: + 353 1 847 4257

awnconsulting

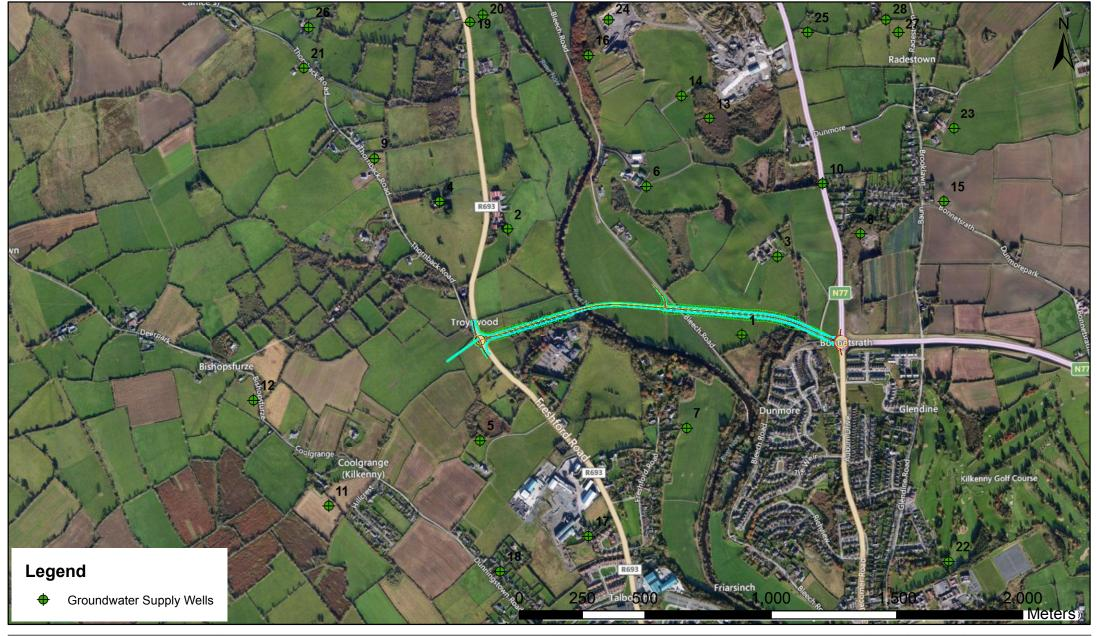
Clifton Scannell Emerson Associates

PROJECT:

CLIENT:

N77 Kilkenny Ring Rd Extension

APPROVED APPD DATE DRAWN CHECKED DRAWING TITLE: D.C D.B D.B 01/02/2013 **Aquifer Vulnerability** No. of Shts SIZE SCALE A4 1:15,000 Figure 9.05 DRAWING NUMBER SHEET REV REVISION DESCRIPTION



Copyright AWN CONSULTING LIMITED All rights reserved. No part of this work may be modified or reproduced or copied in any form or by means - graphic, electronic or mechanical, including photocopying, recording, taping or information retrieval system or used for any purpose other than its designated purpose, without the written permission of AWN Consulting Limited



The Tecpro Building, Clonshaugh Business & Technology Park Dublin 17,

Tel: + 353 1 847 4220 Fax: + 353 1 847 4257 Clifton Scannell **Emerson Associates**

PROJECT:

CLIENT:

N77 Kilkenny Ring Rd Extension

DRAWING TITLE:	DRAWN	CHECKED	APPROV	ED A	APPD DATE	
Groundwater Supply	D.C	D.B	D.B (01/02/2013	
Wells			No. of Shts	SIZE	SCALE	
	Figure 9.06		1	A4	1:15,000	
REVISION DESCRIPTION	DRAWII	NG NUMBER		SHEET	Γ REV	



Copyright AWN CONSULTING LIMITED All rights reserved. No part of this work may be modified or reproduced or copied in any form or by means - graphic, electronic or mechanical, including photocopying, recording, taping or information retrieval system or used for any purpose other than its designated purpose, without the written permission of AWN Consulting Limited



AWN Consulting Ltd

The Tecpro Building, Clonshaugh Business & Technology Park Dublin 17,

Tel: + 353 1 847 4220 Fax: + 353 1 847 4257 Clifton Scannell **Emerson Associates**

PROJECT:

CLIENT:

N77 Kilkenny Ring Rd Extension

DRAWING TITLE:	DRAWN	CHECKED	APPROVED		APPD DATE		
	D.C	D.B	D.B 01		01/0	/02/2013	
EPA Licensed Facilities	Figure 9.07		No. of Shts	SIZE		SCALE	
			1	A4		1:20,000	
EVISION DESCRIPTION	DRAWI	NG NUMBER		SH	EET	REV	



FIGURE 11.1

Noise Survey Locations,

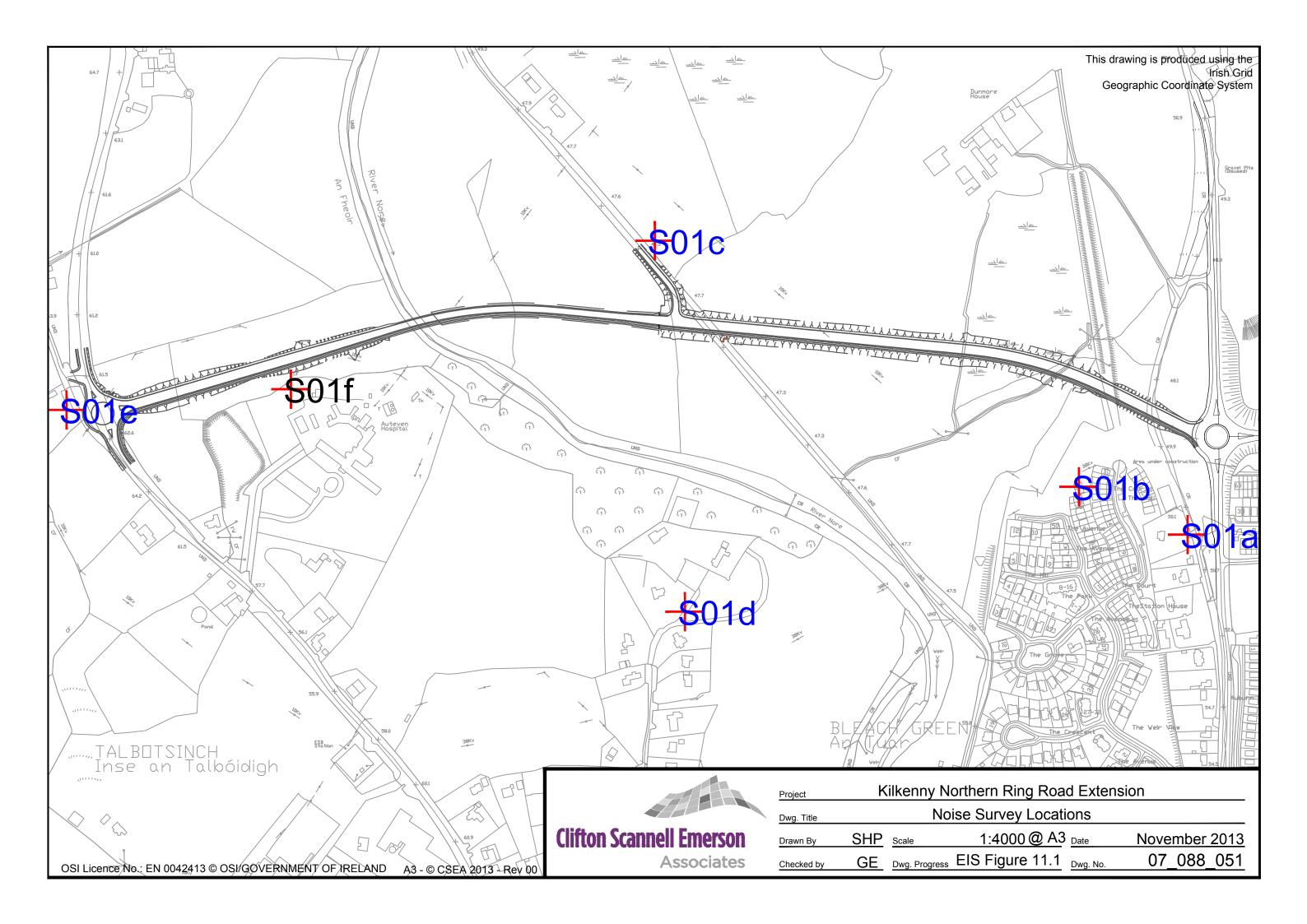
FIGURE 11.2

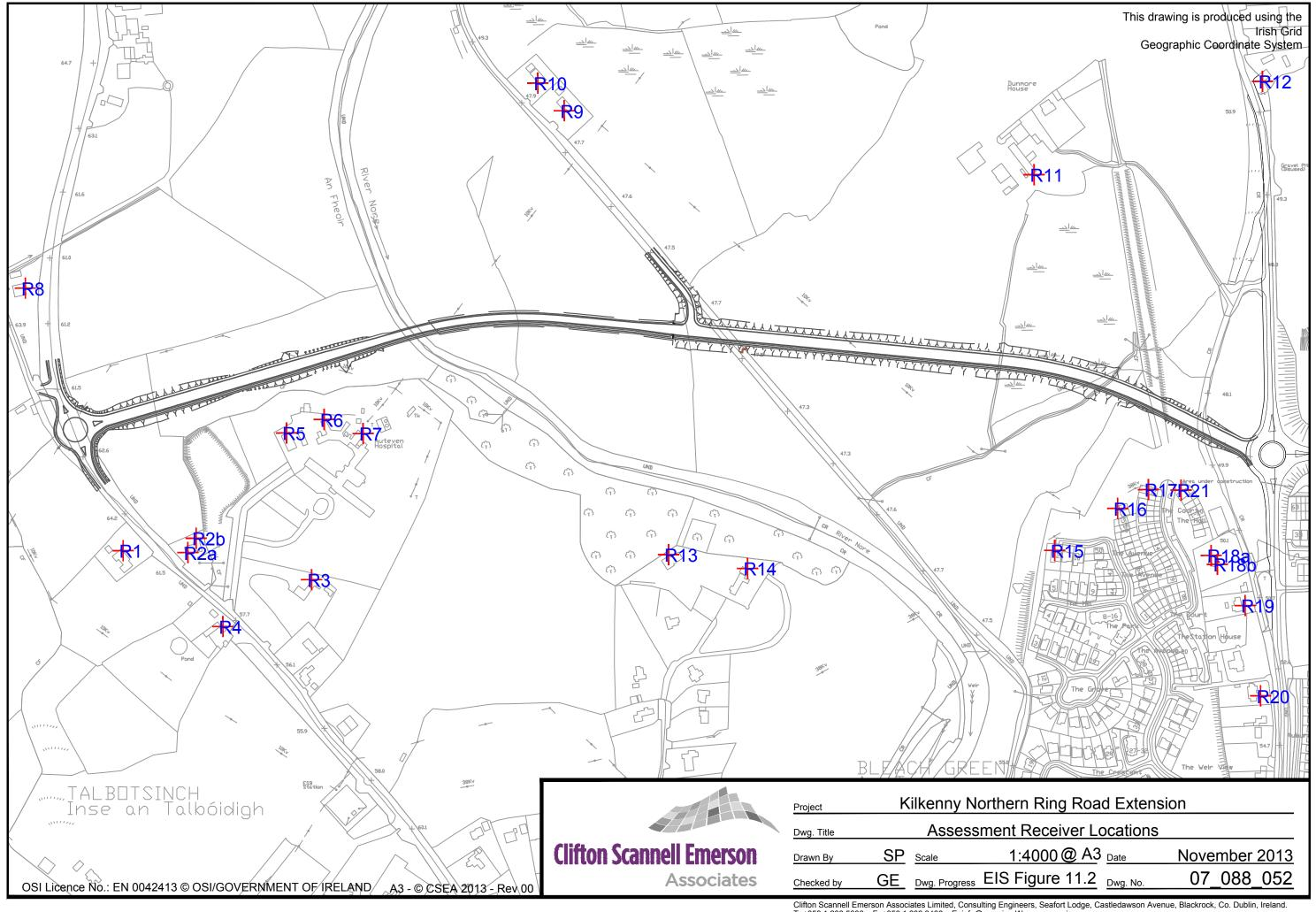
Assessment Receiver Locations

&

FIGURE 11.3

Noise Barrier Locations





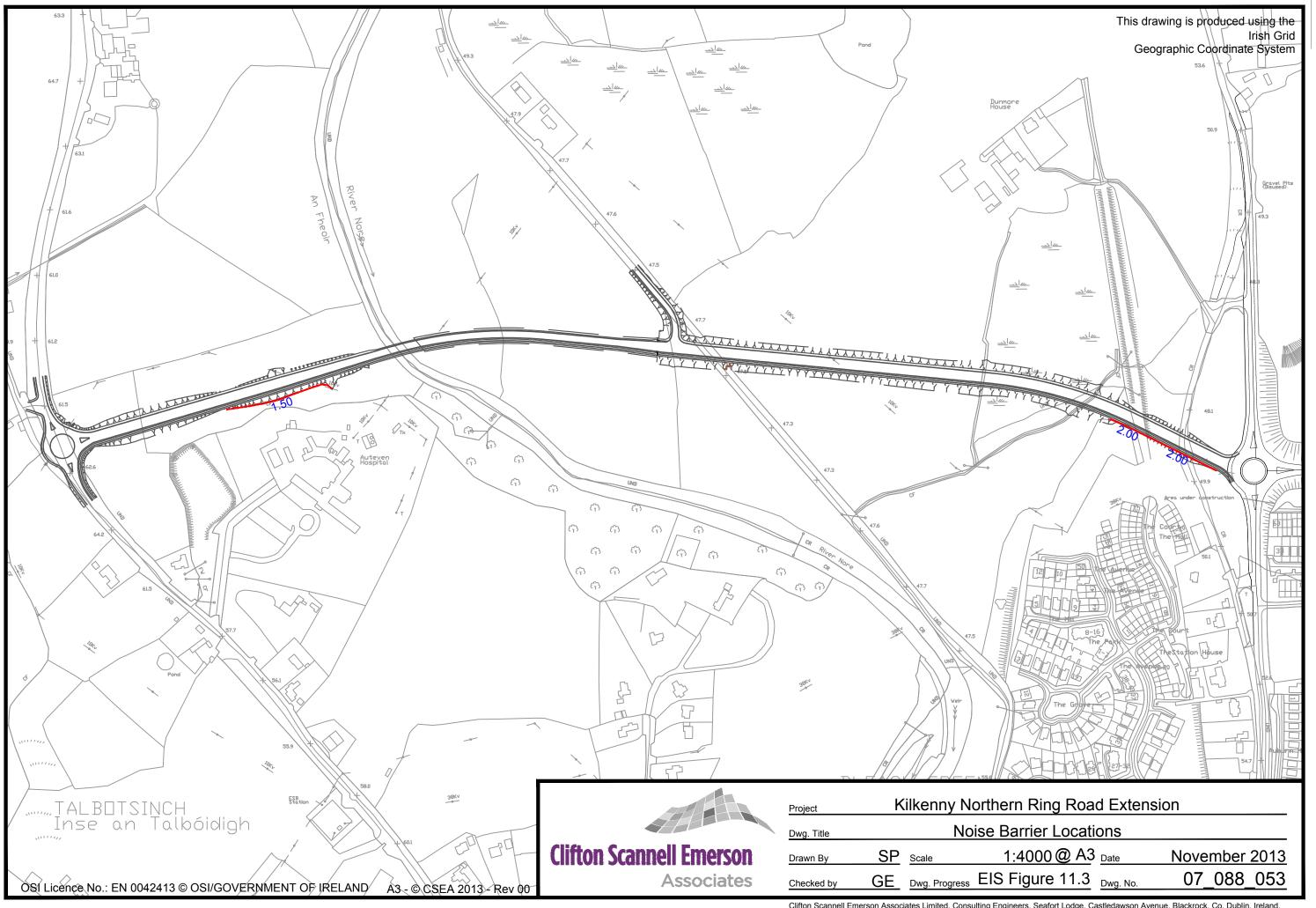




FIGURE 13.1

RMP Map for County Kilkenny,

FIGURE 13.2, 13.3 & 13.4

Extract of Survey Maps 1656, 1839 & 1900

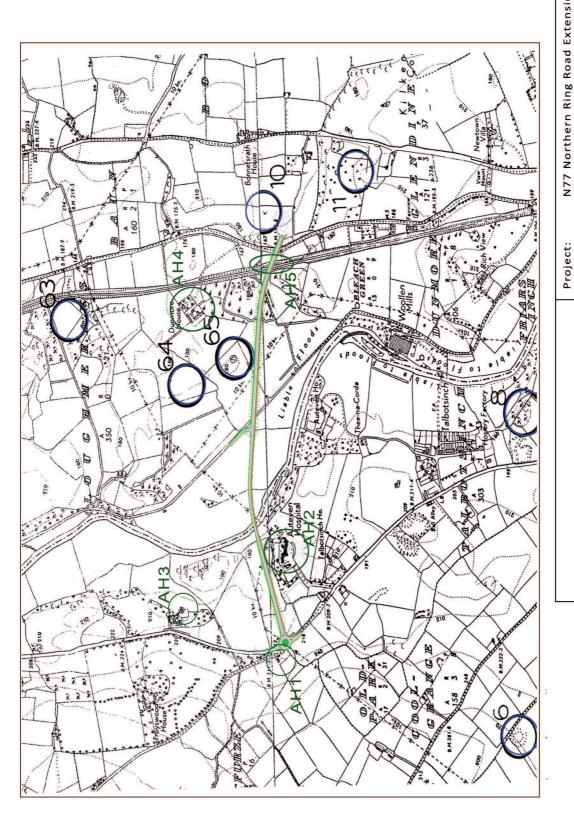
FIGURE 13.5

Aerial Photography showing proposed route

&

FIGURE 13.6

Proposed route options for the Northern Ring
Road Extension



COURTNEYDEERY @ Heritage Consultancy

N77 Northern Ring Road Extension Kilkenny, County Kilkenny

04-06-2013 Fig. 13.1: Date:

RMP map for County Kilkenny, showing site location and architectural heritage

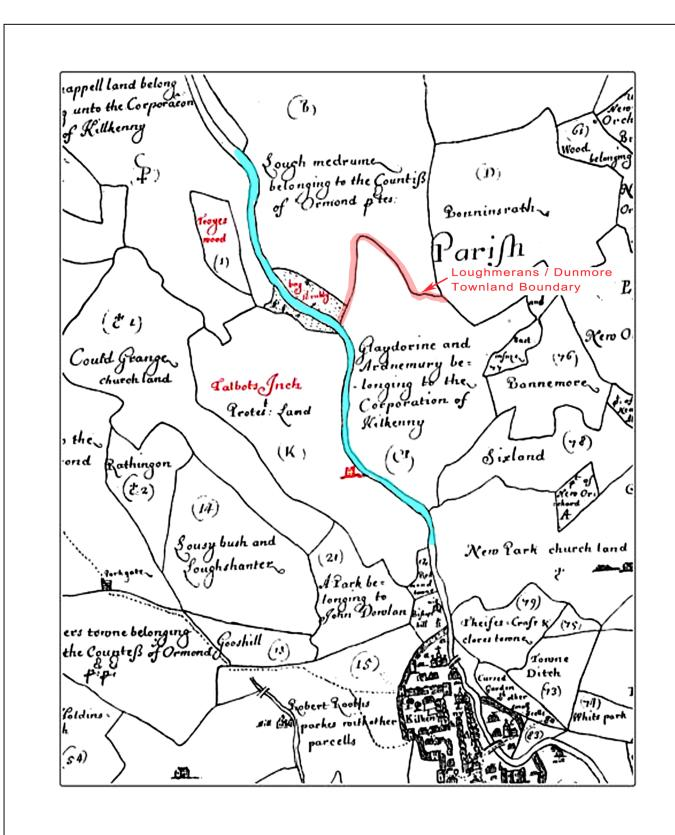
features

Architectural Heritage Features of Merit Key:

AH3

Recorded Archaeological Monument (RMP Site)

KK014-065 Enclosure Site



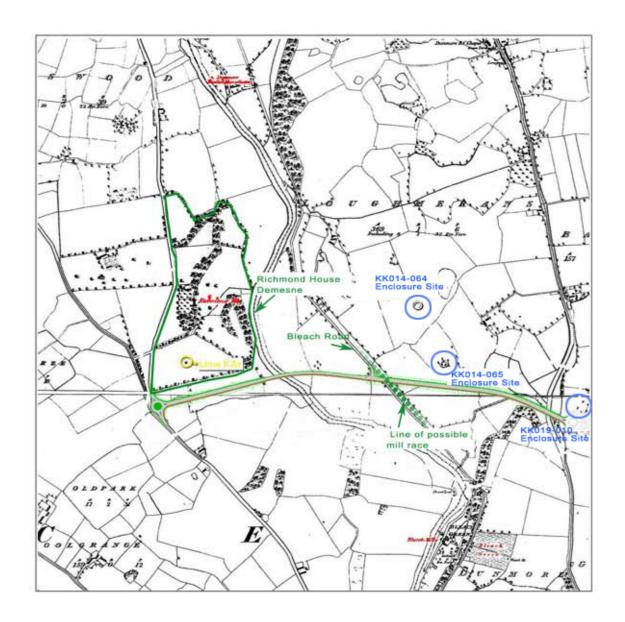
COURTNEYDEERY Deritage Consultancy

Project: N77 Northern Ring Road Extension

Kilkenny, County Kilkenny

Date: 04-06-2013

Fig. 13.2: Extract of Down Survey Map 1656



COURTNEYDEERY Deritage Consultancy

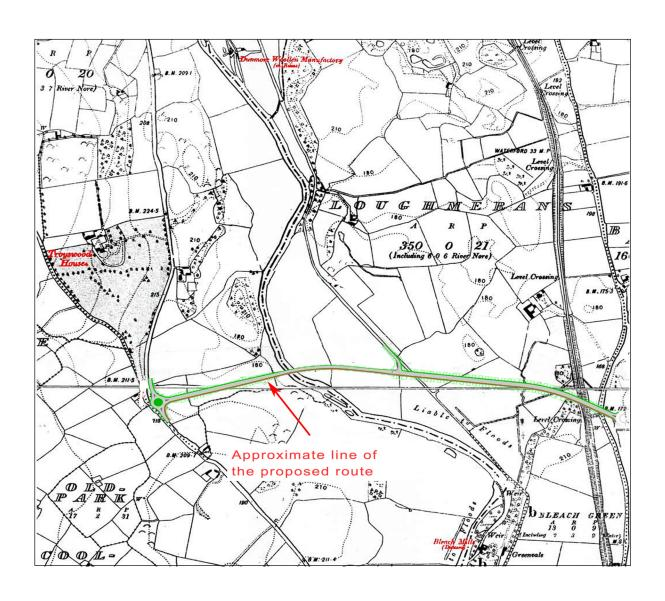
Project: N77 Northern Ring Road Extension

Kilkenny, County Kilkenny

Date: 04-06-2013

Fig. 13.3: Extract of First Edition Ordnance

Survey Map, 1839



COURTNEYDEERY Deritage Consultancy

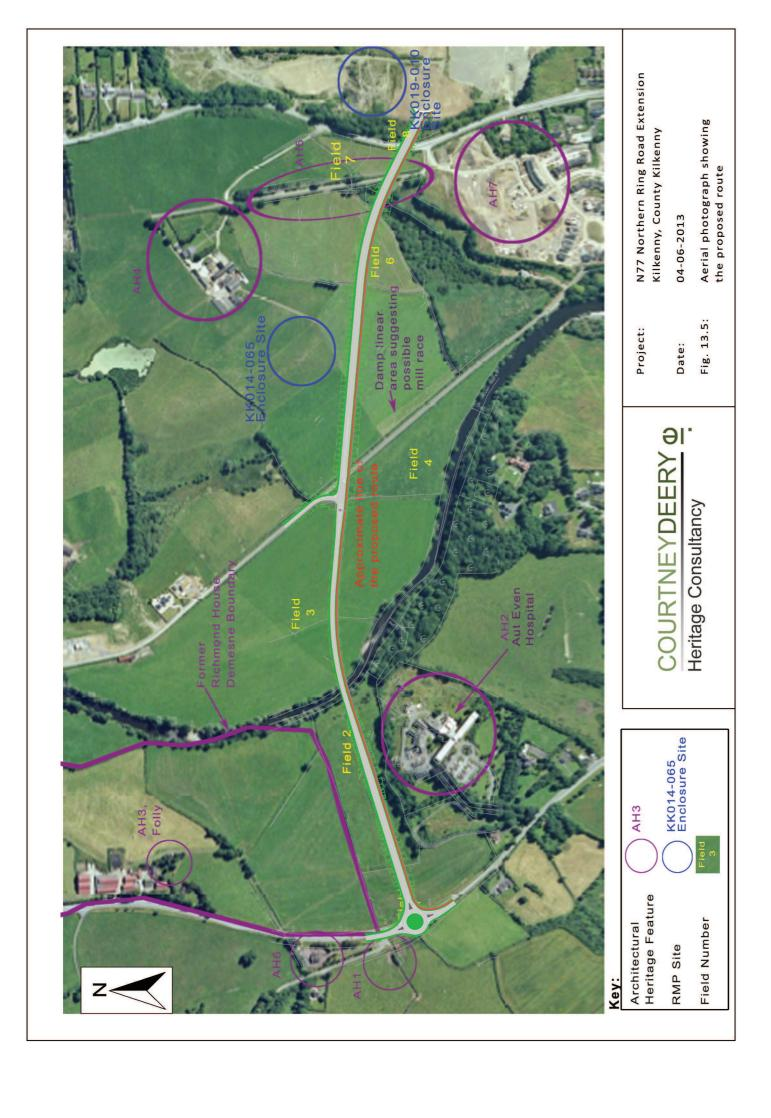
Project: N77 Northern Ring Road Extension

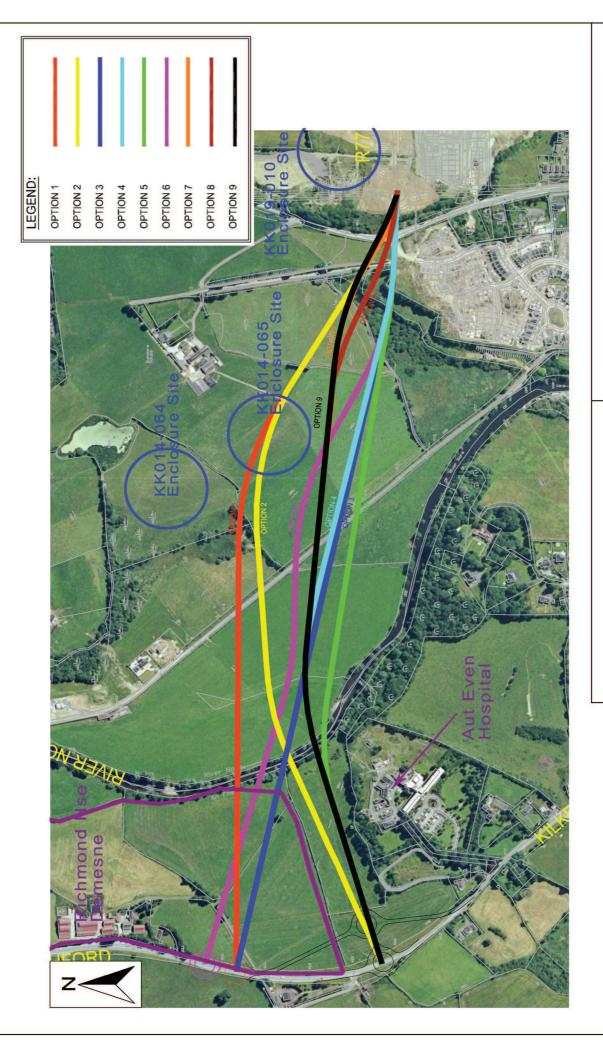
Kilkenny, County Kilkenny

Date: 04-06-2013

Fig. 13.4: Extract of Second Edition Ordnance

Survey Map, 1900





Project: N77 Northern Ring Road Extension Kilkenny, County Kilkenny

04-06-2013

Fig. 13.6: Proposed route options for the Northern Ring Road Extension

COURTNEYDEERY © Date:

Project Number: 07_088

Project: Kilkenny Northern Ring Road Extension – (Freshford Road to Castlecomer Road)

Title: Environmental Impact Statement - Volume 3: Figures



FIGURE 14.1

Proposed Land Take





PLATES 13.1 – 13.18

Architectural, Archaeological and Cultural Heritage Photographs



Plate 13.1 View east along the line of the proposed route through field 1 & 2 from the Freshford Road, with the former demesne boundary visible in foreground



Plate 13.2 View of the folly from field 2, looking north



Plate 13.3 View of River Nore from field 2, looking east



Plate 13.4 View of Auteven Hospital from the proposed route in field 2, looking south





Plate 13. 5 View of River Nore from the east bank in field 3



Plate 13.6 View along Bleach Road, looking south/southwest





Plate 13.7 View east along the proposed route through fields 3 & 4



Plate 13.8 View southeast along possible remains of mill-race in field 5





Plate 13.9 View of recorded enclosure site KK014-065 from proposed route in field 5, looking north/northeast



Plate 13.10 View west along the proposed route through fields 5 & 6, with recorded enclosure site KK014-065 on ridge at right side of photo





Plate 13.11 View of recorded enclosure site KK014-065 from proposed route in field 6, looking north/northwest



Plate 13.12 Farm complex AH 4 viewed from the proposed route





Plate 13.13 Laneway along the top of the railway embankment, looking north/northwest



Plate 13.14 View of surviving underpass of former GSWR railway at Dunmore House





Plate 13.15 Field 7, looking north from proposed route



Plate 13.16 Derelict cottage and outbuilding AH 1, looking west





Plate 13.17 Farm complex AH 4 – view of house from south



Plate 13.18 Farm complex AH 4 – view of farm buildings from southeast

Clifton Scannell Emerson Associates Limited, Civil & Structural Consulting Engineers Seafort Lodge, Castledawson Avenue, Blackrock, Co. Dublin, Ireland.

T. +353 1 288 5006 F. +353 1 283 3466 E. info@csea.ie W. www.csea.ie

